WATER RESOURCES DEVELOPMENT ACT AND LOWER RIO GRANDE VALLEY WATERSHED ASSESSMENT



Lisa McCracken Mairs Project Manager Galveston District Flood Risk Manager Date: 24 MAY 2023









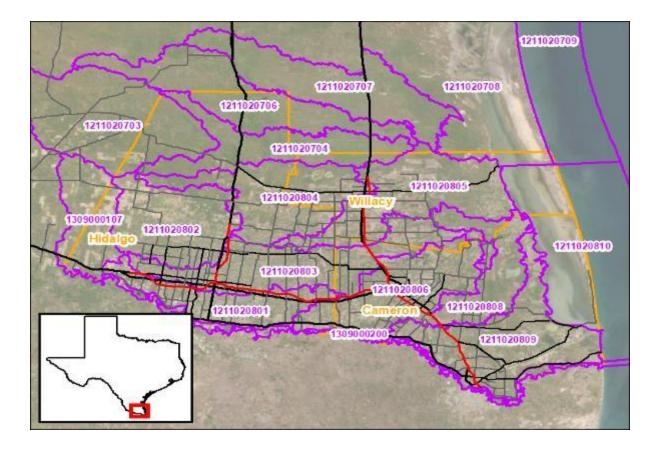
Water Resource Development Act (WRDA)

Lower Rio Grande Valley Watershed Assessment Why do Watershed Assessments USACE and Watershed Assessments Current Status Next Steps

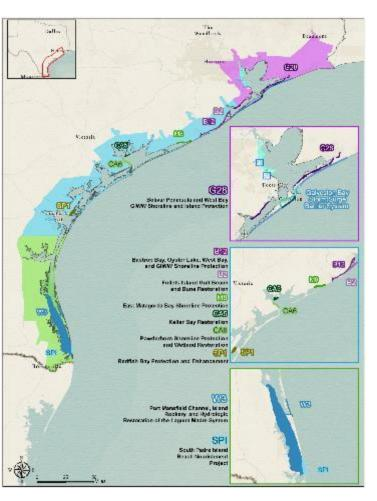


WATER RESOURCES DEVELOPMENT ACT

WRDA 2020



WRDA2022





LOWER RIO GRANDE VALLEY WATERSHED



Photo Credit: Jim Gain







WHY DO WATERSHED PLANNING?



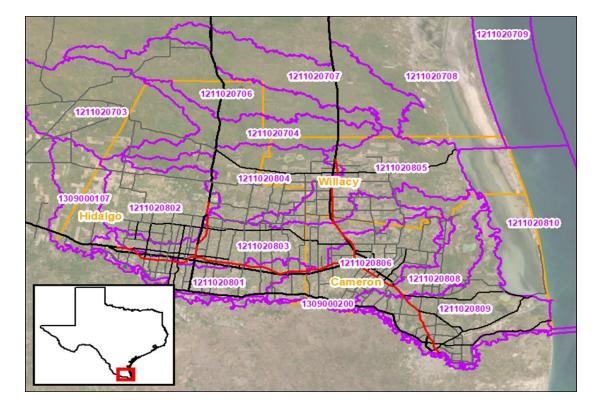












Authorization:

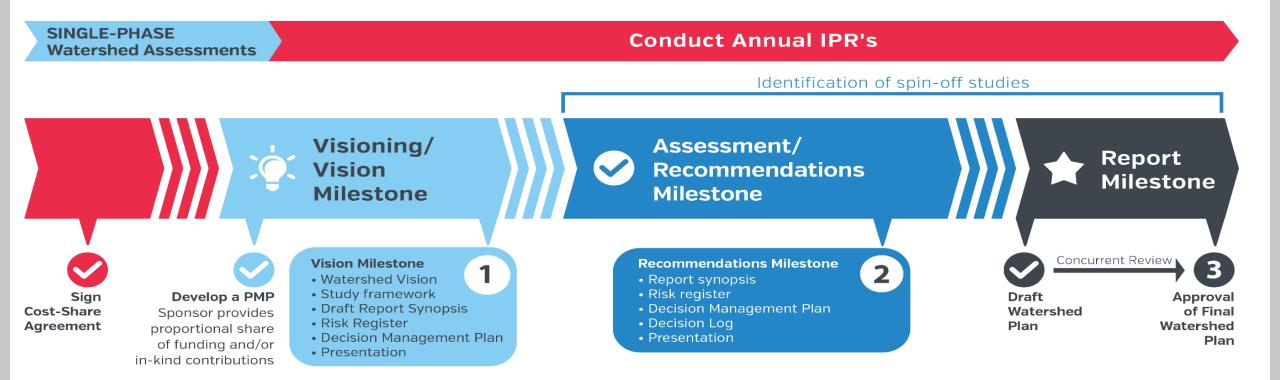
Section 729 of WRDA 1986, as amended, allows USACE to study the water resources needs of river basins and regions of the United States.

Non-Federal Sponsor: Cameron County



WATERSHED PLANNING PROCESS







PROJECT KICK-OFF – APRIL 12, 2023





- Capacity issues
- Coordination efforts
- Emergency Management
- Drought conditions
- Environmental Concerns
- Flood Control Structures
- Water Quality



- Communities built to minimal flood standards
 - More affordable properties are in flood-prone areas
- Farmland susceptible to flooding
- Colonias
- Limited access to funding/resources
- Lack of community outreach and education
- Water-supply issues in under-represented communities

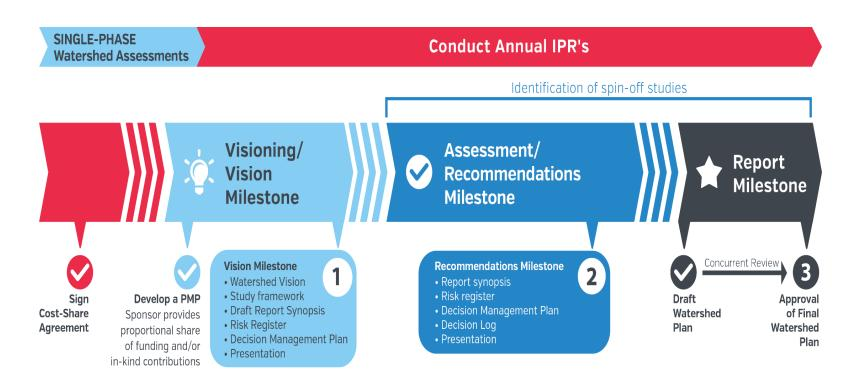


- More National Flood Insurance Program participation
- Adoption Community Rating System policies
- Increased Economic Development
- Alignment of Developer and Community Interests
- Standardized codes and ordinances across region
- Regional Wastewater Treatment Program
- Education on flood zone development



1. Identify Problems and Opportunities

- 2. Inventory and Forecasting
- 3. Identify and Screen Measures
- 4. Formulate Initial Array of Alternatives / Strategies
- 5. Refine Initial Array & Evaluate Focused Array of Alternatives / Strategies
- 6. Strategy Comparison & Selection







Lisa McCracken Mairs Project Manager Lisa.M.Mairs@USACE.Army.Mil 409-502-7152



